

HHSA West River Race

Date	Saturday, August 22, 2020					
Eligibility	All members of HHSA, PCRC, and SMSA are invited to participate. There is no fee for entry.					
Classes	NS A, NS B, Shorthanded.					
	Non-Spin A is boats with a PHRF less than 150. Non-Spin B is boats with a PHRF of 150 or greater. The shorthanded class is boats racing with one or two crew (counting the skipper).					
	Short or Long	Short or Long	Short or Long			
	NS A	NS B	Shorthanded			
Approx. Times	The table shows the approximate times for the race.					
	Signal	NS A	NS B	Shorthanded		
	Warning	1055	1100	1105		
	Preparatory	1056	1101	1106		
	One-minute	1059	1104	1109		
	Start	1100	1105	1110		
Class Flags						
	NS B - "6" flag					
	Shorthanded - "5" flag					
	Competitors are not required to display the class flag					
Radio	Boats should monitor VHF Channel 68 for courtesy communications from the Race Committee.					
Skippers'	None.					
Meeting	Preregistration on <u>www.hhsa.org</u> is required.					
Registration	HHSA entrants should register on the HHSA website. Non-HHSA entrants should submit the following information to the HHSA Rear Commodore Racing via e-mail at jichgag@aol.com or via mail at Michel Jichlinski, 2312 Ashboro Dr., Chevy Chase, MD 20815:					



	Boat name. Owner/skipper. Boat make and model. Owner club affiliation. PHRF Circular Random ratings. PHRF Upwind Sail Area-to-Displacement ratio. E-mail or phone contact for owner/skipper.			
	An entrant list will be maintained on the HHSA web site racing page.			
Rendezvous	Race Committee at HHSA A at approx. 1000 hours			
Start	Between Committee Boat and HHSA A			
Finish	In Galesville between the RC Flag on the Racing Platform at the end of Pirates Cove pier and the Orange/White marker.			
Course	Leave to port: Can 83A, West River Bell G1, West River G1A			
	In addition West River Markers 2, 3, 4, 5, and 6 plus the white shoal mark between Markers 3 and 5 shall be passed on the channel side.			
	Approximately 13 nautical miles.			
Scoring	Scoring will be Time-on-Time using PHRF Circular Random ratings and the following formulae:			
	Corrected time = (elapsed time) x (time correction factor, TCF)			
	TCF = 650 / (550 + PHRF rating)			
Check In	Upon reaching the starting area and prior to the race, boats shall check in with the Race Committee by coming close and hailing. Keep radio usage to a minimum.			
Time Qualifications	In order for the race to qualify, the lead boat in each class must finish within six hours of the class start. The Race Committee will stay on station until at least 90 minutes after the last class qualifies. Boats finishing after the Race Committee has left station shall take their own finish times and report their results to the Race Committee on the same day of the event. Boats retiring from the race after starting should notify the Race Committee via Channel 68, or text the HHSA Rear Commodore Racing (Michel Jichlinski) at 301- 536-8040.			
Protests	The protest time limit is 2 hours after racing has concluded for the day.			
Compliance with Maryland Covid-19 executive orders and laws.	HHSA racing will not take place unless Maryland allows recreational boating and racing. It is the responsibility of each skipper to ensure that he/she is complying with all social distancing requirements, as well as all other state laws and executive orders, while participating in HHSA racing.			
Crew Limits	HHSA does not set crew limits for Non-Spin A and Non-Spin B (Please refer to compliance with regulations above). Boats racing in the short-handed class			
-				



	are limited to one or two crew counting the skipper (i.e. double handing or single handing), young children do not count towards the crew number.
Special Instructions	Spinnakers are not permitted. Double Head sails are not permitted
	Head sail changes, whisker poles, and reefing the main are permitted.
	Use of PFDs is encouraged but not mandated. Each individual skipper shall use his/her own judgment in deciding whether or not to require his/her crew to wear PFDs.
	Boats racing in the shorthanded class only may use autopilots, tiller pilots or wind vanes.
	At the discretion of the Race Committee, racing may not be conducted if a small craft advisory is in effect, if there is a chance of thunderstorms, or if the true wind speed is over 20 knots. The RC is encouraged to announce cancellations in advance on VHF Channel 68. In all conditions the decision to participate in a race is the responsibility of the captain.
Awards	Awards will be presented at the HHSA Winter Banquet. For HHSA boats, counts towards High Point, and Commodore's Cup. See HHSA Racing Rules for details.
Social	TBD
Other	Amendments to the Sailing Instructions will be posted no later than Friday August 24 on the HHSA web site: hhsa.org.

Appendix A -SPECIAL INSTRUCTIONS

8.1 Handicaps for Cruising Boats

Cruisers will be assigned provisional PHRF handicaps by the Official Scorer or by the Rear Commodore/Racing after the race based on the PHRF of New England posted ratings.

8.2 Grounding - Rule 42.3(i)

This modifies Rule 42. To get clear after grounding, a boat may use force applied by a propulsion engine provided the boat does not gain a significant advantage in the race.



Appendix B SUPPLEMENTARY COURSE INFORMATION

Location of Selected Marks

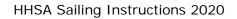
The following table shows approximate positions of HHSA and Government marks. The location of PCRC marks is presented further below. A more complete listing can be found on the Racing website and in the HHSA Course Book.

Mark	Latitude (N)	Longitude (W)	HHSA
Herring Bay 1 (Green)	38° 44.433'	076° 30.838'	W
Herring Bay 2 (Red)	38° 44.526'	076° 32.698'	Y
81A (Green)	38° 43.576'	076° 29.939'	Ι
83A (Green)	38° 46.134'	076° 29.701'	0
HHSA A (Yellow)	38° 44.647'	076° 31.993'	А
HHSA B (Yellow)	38° 45.450'	076° 31.650'	В
HHSA C (Yellow)	38° 45.500'	076° 30.320'	С
West River 1 (Green)	38° 51.851'	076° 26.999'	Z

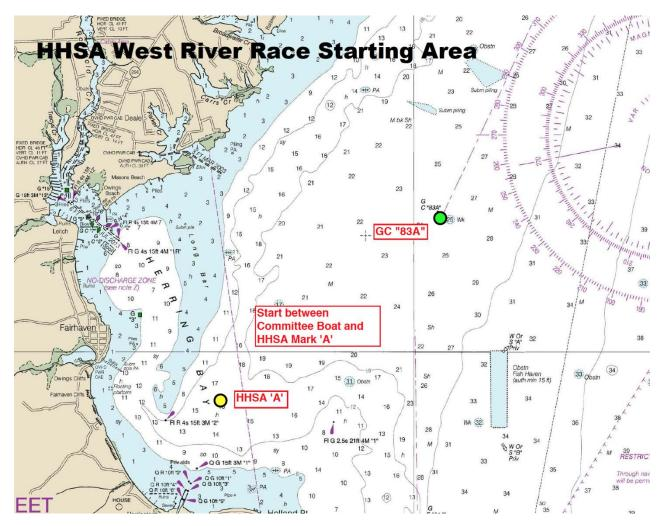


Location of Finish Line



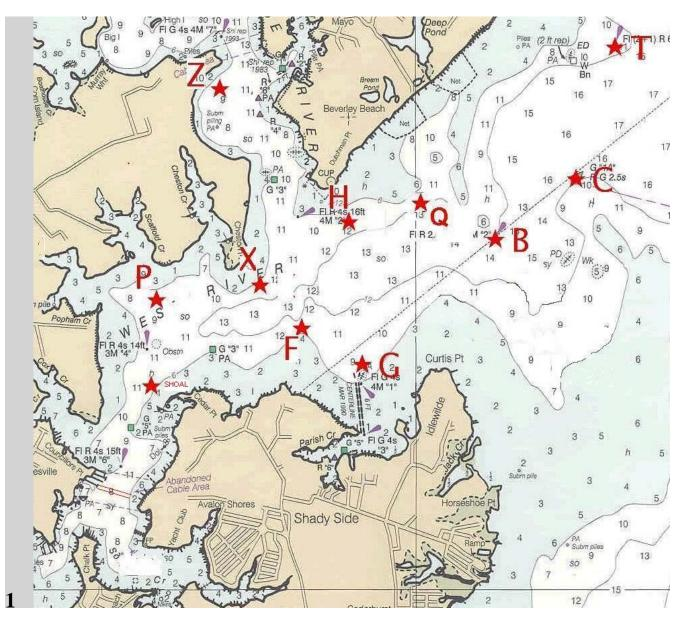








PCRC West River Marks



PCRC Mark Locations (Approximate):

- S (Shoal) 38 degrees 51'.0N, 76 degrees 31'.9 W
- P 38 degrees 51'.6N, 76 degrees 31'.9 W
- X 38 degrees 51'.5N, 76 degrees 31'.1 W
- F 38 degrees 51'.4N, 76 degrees 30'.8 W
- G- 38 degrees 51'.2N, 76 degrees 30'.5 W



- H 38 degrees 51'.9N, 76 degrees 30'.7 W
- Z- 38 degrees 52'.8N, 76 degrees 31'.3 W
- Q- 38 degrees 52'.0N, 76 degrees 30'.1 W

GOVERNMENT MARKS:

- B (R 2) 38 degrees 51'.94N, 76 degrees 26'.4 W
- C (G 1A) 38 degrees 52'.20N, 76 degrees 28'.9 W
- T (fl (2+1)R) 38 degrees 53'.00N, 76 degrees 28'.60 W